

The new BusConnects network is rolling out in the North of Dublin

Phase 3 Routes

N4 Blanchardstown - Point Village via Collins Avenue

N6 Finglas - Howth Junction via Beaumont Hospital







The new BusConnects network

The new network follows from three rounds of public consultation which concluded in 2020. It will improve the existing Transport for Ireland (TFI) network by providing enhanced bus services with high frequency spines and new local, orbital and radial routes.

This new network is being introduced on a phased basis over the coming years. The first two phases commenced in 2021. The next phase involves services in the North of Dublin serving areas including:

- Blanchardstown
- Finglas
- Ballymun
- Santry
- Glasnevin
- Donnycarney

- Killester
- Coolock
- Kilbarrack
- East Wall
- Beaumont Hospital
- DCU

Some of the many benefits of BusConnects include:

- Increased capacity and frequency
- Increased all day, night-time and weekend services
- Improved ticketing to allow for free interchange between services

We are now entering Phase 3 of the Network Redesign

Phase 3, which commences on May 29, involves the introduction of Northern orbital routes N4 and N6.

The N4 will be operated by Dublin Bus. The N6 will be operated by Go-Ahead Ireland.

This will coincide with the removal of the following routes:

- 17a (Blanchardstown Howth Junction) and
- 31d (Baldoyle DCU Helix)

Fares

The TFI 90 Minute Fare now applies to most journeys in the Dublin area when using a TFI Leap Card. It includes the option to transfer for free between Dublin City Bus (Dublin Bus and Go-Ahead Ireland), Luas, DART and commuter rail (zones 1 to 4 in the Short Hop Zone). Just touch on your last journey within 90 minutes of the first.

TFI Leap Fares	Adult	Young Adult / Student	Child
Short Fare	€1.30	€0.65	€0.65
TFI 90 Minute Fare	€2.00	€1.00	€0.65


Fares apply until end of 2022.



Frequency Guide: N4 & N6

There is a 10 minute frequency on both the N4 and N6 at most times on weekdays and Saturdays, with buses running every 15 minutes during the daytime on Sundays and every 20 minutes on Sunday evenings.

Route N4 also has an overnight service, running every 30 minutes on all nights of the week.



	Weel	κd	a١	ys													
Route no.		5	6 Th	7	 _	10 1 ⁻							 	 	12 etwe		3 4
N4	Blanchardstown Shopping Centre - Point Village	20				a	opro	x. ev	ery ·	10 m	inute	es		15	30 3	0 30	30 30
N6	Finglas - Howth Junction	20				a	opro	x. ev	ery ·	10 m	inute	es		15		_	

	Satu	rd	ay	/S																
					AM						PI	1						I	AM	
Route no.		5	6	7	8	9 10 11	12	1	2 3	4	5	6 7	7	8 9	1C	11	12	1	2	3 4
110.			Th	e n	umb	er in each b	oox k	elo	w is t	he e	хрес	ted ti	ime	in n	ninu	es k	etw	een	buse	25
N4	Blanchardstown Shopping Centre - Point Village	20	15	15	15	appro	ox. e	very	10 m	inut	es	1!	5 1	5 15	15	15	30	30	30 3	30 30
N6	Finglas - Howth Junction	20	15	15	15	appro	ox. e	very	10 m	inute	es	1!	5 1	5 15	5 15	15	15		-	

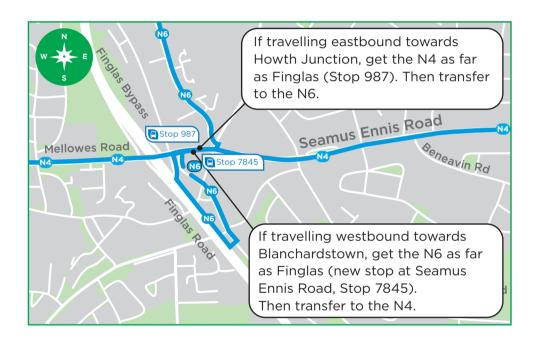
	Sundays & B	ar	٦k	: -	oh	lic	days	5												
					AM						F	PM						Α	M	
Route		5	6	7	8	9	10 11	12 1	2	3	4 5	6	7 8	3 5	9 10	11	12	1 2	2 3	4
no.			Th	ne n	umb	er i	n each b	oox be	low	s the	expe	ctec	ltime	in r	ninut	es b	etw	een b	uses	
N4	Blanchardstown Shopping Centre - Point Village	30	3C	3C	20	20	арр	orox. e	very	15 mi	nutes		20 2	0 2	0 20	20	30	30 3	0 30	30
N6	Finglas - Howth Junction	-	-	3C	20	20	app	orox. e	very	15 mi	nutes		20 2	0 2	0 20	20	30		-	



Interchange

Between routes N4 & N6 at Finglas

If you wish to travel between Blanchardstown and Ballymun, Santry, Beaumont, Coolock or Howth Junction, you will be able to transfer between the N4 and N6 at Finglas at no additional cost with the TFI 90 Minute Fare using your TFI Leap Card.

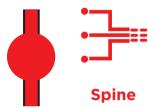


Between route N4 & other services

Passengers wishing to travel between Baldoyle, Kilbarrack, Raheny and DCU can transfer at Killester, between H-spine services and route N4, at no additional cost with the TFI 90 Minute Fare. Transfer between Dublin City Bus (Dublin Bus and GAI), LUAS, DART and commuter rail (zones 1 to 4 in the Short Hop Zone) is also free with the TFI 90 Minute Fare.

New Network Route Types

The network redesign introduces five types of route that each operate in different ways.



Spines are very frequent routes made up of individual bus services that are timetabled to work together over their common sections.



Orbitals provide connections between suburbs, without having to travel into the city centre.



Locals provide connections to local centres and link to onward transport connections.



Radials are other services that operate into Dublin city centre. These services are not part of any spine and operate to their own timetable.



Peak routes operate during peak travel periods, providing additional capacity along key bus corridors. Express routes are direct services from outer suburbs to the city centre during peak hours, serving limited stops to get passengers to their destination faster.

Benefits of the BusConnects programme

BusConnects is the National Transport Authority's programme to greatly improve bus services in Irish cities.

It will provide additional capacity and increased frequency, especially at evenings and weekends. More 24-hour services will be introduced which will assist shift workers and support the night-time economy.

The BusConnects Network Redesign in Dublin is introducing high frequency spine and radial routes that operate into Dublin City centre, new orbital routes for faster crosssuburban trips, and new local routes to provide important connections within local areas. Peak services will provide additional capacity at the busiest travel times.

New simplified

0000

200km of cycle

lanes/tracks

fares system



New Park &

Ride facilities

at key locations









For information on the N4 please contact: **Dublin Bus:**



01 873 4222



customercomment@dublinbus.ie



www.dublinbus.ie

For information on the N6 please contact: **Go-Ahead Ireland:**



0818 804071



customercomment@goaheadireland.ie



www.goaheadireland.ie



The Travel Assistance Scheme is run by Dublin Bus on behalf of Transport for Ireland within the Greater Dublin Area. Its aim is to help customers use public transport on their own, especially those with disabilities and reduced mobility.

The scheme is open to all over the age of eighteen, and available on Dublin City buses (operated by Dublin Bus and Go-Ahead Ireland), Luas and DART services in the Greater Dublin Area. For further information on how to use the scheme call (01) 703 3204 or email travel.assist@dublinbus.ie

Get the apps:



Planner



Ireland

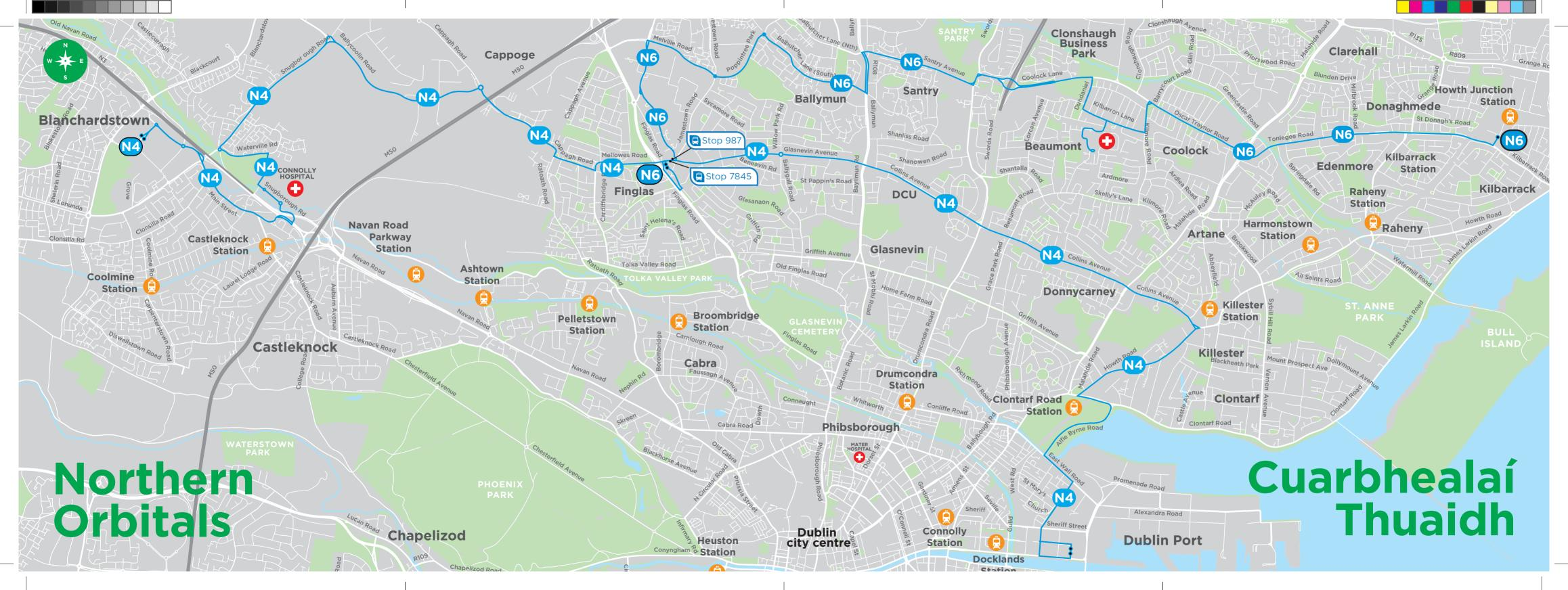






Driver Check

www.transportforireland.ie





N6 C Gabhal Bhinn Éadair Howth Junction

Stáisiún Dóiteáin Chill Bharróg Kilbarrack Fire Station

I.S. an Taoibh Thuaidh Northside SC

Stáisiún Bhóthar Chluain Tarbh Clontarf Road Station

An Port Thoir East Wall

Ospidéal Beaumont Beaumont Hospital

> Cill Easra Killester

Sráidbhaile an Iosta Point Village

Seantrabh Santry

DCU, Ascaill Uí Choileáin DCU Collins Avenue

Lána Bhaile Bhúiséir Balbutcher Lane

áirc Chrann Phapáin Poppintree Park

Ascaill Ghlas Naíon Glasnevin Avenue

Baile Shéarlai Charlestow

N6 Srbhl Fhionnghlaise Finglas Village

Páirc Gnó Stadium Stadium Business Park

Ospidéal Uí Chonghaile Connolly Hospital

I.S. Bhaile Bhlainséir Blanchardstown SC



Only principa	Only principal areas shown on route diagram	
Lá / Day	Bealach / Route	Neasmhinicíocht le linn an lae Approx day-time frequency
Laethanta le linn na	N4	gach 10 nóiméad / every 10 minutes
seachtaine Weekdays	N6	gach 10 nóiméad / every 10 minutes
An Satharn	N4	gach 10-15 nóiméad / every 10-15 minutes
Saturday	N6	gach 10-15 nóiméad / every 10-15 minutes
An Domhnach	N4	gach 15-20 nóiméad / every 15-20 minutes
Sunday	No	

Chun mionsonraí a fháil faoi na stadanna uile, téigh chuig Aip Pleanálaí Turais TFI For full stop details go to the TFI Journey Planner App.

